CASS COUNTY NORTH DAKOTA Opens March 19, 8AM (CLOSES: TUESDAY, MARCH 23, 12PM)

LAND AUCT Timed Online



Patrick J. & Deborah A. Holzem Revocable Trusts | Patrick J. & Deborah A. Holzem, Trustees
Contact Max Steffes at Steffes Group, 701.237.9173 or 701.212.2849 or visit at SteffesGroup.com

Terms & Conditions Cass County, ND

The Terms and Conditions of Sale are set forth upon this page in this Buyer's Prospectus and the Earnest Money Receipt and Purchase Agreement (the "Purchase Agreement"). The information set forth is believed to be accurate. However, the owner of the properties and Steffes Group make no warranties or guaranties expressed or implied. Information contained in this document was collected from sources deemed to be reliable and is true and correct to the best of the writer's knowledge. Auctioneers and owners will not be held responsible for advertising discrepancies or inaccuracies.

All announcements on auction day take precedence over previously advertised information.

Prospective buyers are advised to consult with an attorney of their choice with respect to the purchase of any real property including but not limited to, seeking legal advice from their own attorney regarding disclosures and disclaimers set forth below.



SPECIFIC TERMS FOR **ONLINE ONLY AUCTION**

This is an online only auction with no buyer's premium.

Steffes Group along with their employees are seller's agents and are licensed in the state where the property is located. We strongly recommend buyers secure buyer representation, at their expense, in all real estate transactions.

Bid placed within the last 4 minutes of the auction will extend the auction an additional 4 minutes. Bid extensions continue and auction does not end until there are no bids for 4 minutes.

This property sells for cash with no owner • financing. Bidders must have financing secured prior to bidding. The sale of this property IS NOT contingent on the bidder securing financing.

The auction begins at 8AM on March 19, 2021, and will end at 12PM Tuesday, March 23, 2021.

- All bidders must register with SteffesGroup.com as an online bidder to participate in the auction.
- All bidders must register their name, address and telephone number in order for your bidding number to be approved.
- The successful bidder will be required to sign an Earnest Money Receipt and Purchase Agreement at the close of the real estate auction. A total deposit of 10% of the purchase price will be required. Those funds will be placed in a Real Estate Trust Account as good faith money until closing.
- The contract signing will take place at Steffes Group, 2000 Main Avenue East, West Fargo ND.
- If the winning bidder is unable to come to the Steffes office for signing of the contract, contact Max Steffes 701.237.9173. Arrangements will be made to email or fax a copy of the contract for signature. The buyer would fax the signed copy back to 701.237.0976 or send a scanned copy by email.
- Purchasers who are unable to close because of insufficient funds will be in default and the deposit money will be forfeited. Balance of the purchase price must be paid in full at closing in 45 days.

- Closing will take place on or before Friday, May 7th, 2021.
- Prior to closing, SELLER at SELLER'S expense and election shall furnish to Buyer either: (i) an abstract of title updated to a current date, or (ii) an ALTA title insurance commitment for an owner's policy of title insurance in the amount of the purchase price. Seller shall provide good and marketable title. Zoning ordinances, building and use restrictions and reservations in federal patents and state deeds, existing tenancies, easements and public roads shall not be deemed encumbrances or defects.
- 2021 Taxes to be paid by BUYER. 2020 Taxes to be paid by SELLER. Subsequent taxes and or special assessments, if any, to be paid by buyer. Real Estate Taxes are subject to reassessment under new owner.
- Closing Agent Fee will be shared equally between Buyer and Seller.
- The auction sale is for registered bidders and their guests. All bidding is open to the public and the property is offered for sale to qualified purchasers without regard to sex, race, color, religion, natural origin or handicap.
- Please note the bidding will not close and property will not be sold until everyone has had the opportunity to make his or her highest and best bid.
- THE PROPERTY WILL BE SOLD AS IS WITH NO WARRANTIES **EXPRESSED OR IMPLIED.**
- THE PROPERTY WILL BE **SOLD SUBJECT TO SELLER** CONFIRMATION.

PROPERTY SOLD WITHOUT WARRANTY

All dimensions and descriptions are approximations only based upon the best information available and are subject to possible variation. Sketches may not be drawn to scale and photographs may not depict the current condition of the property. Bidders should inspect the property and review all the pertinent documents and information available, as each bidder is responsible for evaluation of the property and shall not rely upon the Seller, Broker or Auctioneer, their Employees or Agents. The property will be sold AS IS and without any warranties or representations, expressed or implied.

SUCCESSFUL BIDDER

The successful bidder of the property shall be determined by competitive bidding. Should any dispute arise between bidders, the auctioneer shall have the right to make the final decision either to determine the successful bidder or to re-offer the property that is in dispute. The auction will be recorded and the auctioneer's records shall be conclusive in 5. Check the selling price of previously all respects.

SELLER'S PERFORMANCE

The Seller has agreed to the terms of the sale as published. However, the Broker and Auctioneer make no warranties or guarantees as to the Seller's performance.

AGENCY DISCLOSURE

Steffes Group, Inc. is representing the Seller.

POSSESSION

Possession will be at closing or completion of current crop harvest, whichever is later, unless otherwise agreed to in writing and agreeable by buyer and seller.

MINERAL RIGHTS

All mineral rights, if any, held by Seller will be transferred upon closing. However, the Seller does not warrant the amount or adequacy of the mineral rights.

ENVIRONMENTAL DISCLAIMER THE BIDDING STRATEGY

The Seller, Broker and Auctioneers do not warrant with respect to the existence or nonexistence of any pollutants, contaminants or hazardous waste prohibited by federal, state or local law. Buyer is responsible for inspection of the property prior to purchase for conditions including but not limited to water quality, and environmental conditions that may affect the usability or value of the property. No warranties are made as to the existence or nonexistence of water wells on the property, or the condition of any well.

EASEMENTS AND SURVEY

The property to be sold is subject to any restrictive covenants or easements of record and any results that an accurate survey may show.

BIDDING PROCEDURE

As a buver you have two objectives to accomplish:

- 1. Purchasing the property.
- 2. Purchasing the property at a price you can afford.

How is this accomplished?

- 1. Estimate comparative value.
- 2. Experienced buyers always decide what to pay before the bidding begins.
- 3. Inspect the property carefully.
- 4. Compare with other properties available in the area.
- sold properties.
- 6. Discuss your buying plans with a lender. Have your financing arrangements made in advance.
- 7. This sale is not subject to financing.

AVOID OVER OR UNDER BIDDING

- · Always bid on a property toward a price.
- Establish that price before the bidding begins. By doing this you will avoid getting caught up in the auction excitement and pay a price that is too high for the market or one that you cannot afford. It will also make you confident to bid to your established fair market value. Many bidders who do not plan ahead end up with regrets after the auction because they were too nervous or uncertain about their judgment to bid.

- Research and know the value of the property.
- Have your financing arranged before the auction.
- Establish your highest and best bid before the bidding begins.
- Make your bids promptly to force other bidders up or out without delay

SELLER'S 1031 EXCHANGE

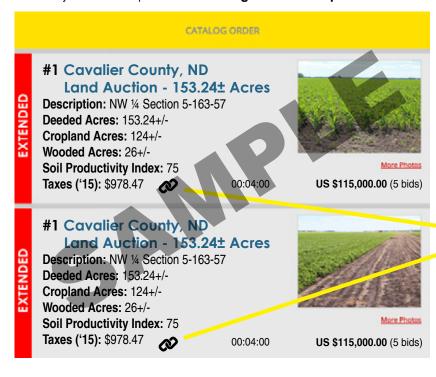
Buyer is aware and acknowledges that Seller intends to perform an IRC Section 1031 tax deferred exchange. Seller requests Buyer's cooperation in such an exchange and agrees to hold Buyer harmless from any and all claims, costs, liabilites, or delays in time resulting from such an exchange. Buyer agrees to an assignment of this contract by the Seller.

Bidding Process Cass County, ND

Multi-Tract Timed Online Bidding Process Please note the bidding will not close up there has been no bidding activity for a posited of 4 minutes. This is accomplish.

Please note the bidding will not close until period of 4 minutes. This is accomplished

through the bid extension feature of our website. Bids placed within the last 4 minutes of the auction will extend the auction an additional 4 minutes. Bid extensions continue and the auction does not end until there are no bids for 4 minutes. Our goal is to realize the highest return to the seller, and satisfy all interested parties. All bidding will be on a per tract basis. We will not have "per acre" bidding.



This is an AUCTION! To the Highest Bidder.

The bidding will not close and property will not be sold until everyone has had the opportunity to make his or her highest and best bid. PLEASE NOTE THIS IS A SAMPLE FOR THE TIMED ONLINE BIDDING PLATFORM AND DOES NOT REPRESENT THIS AUCTION SALE!

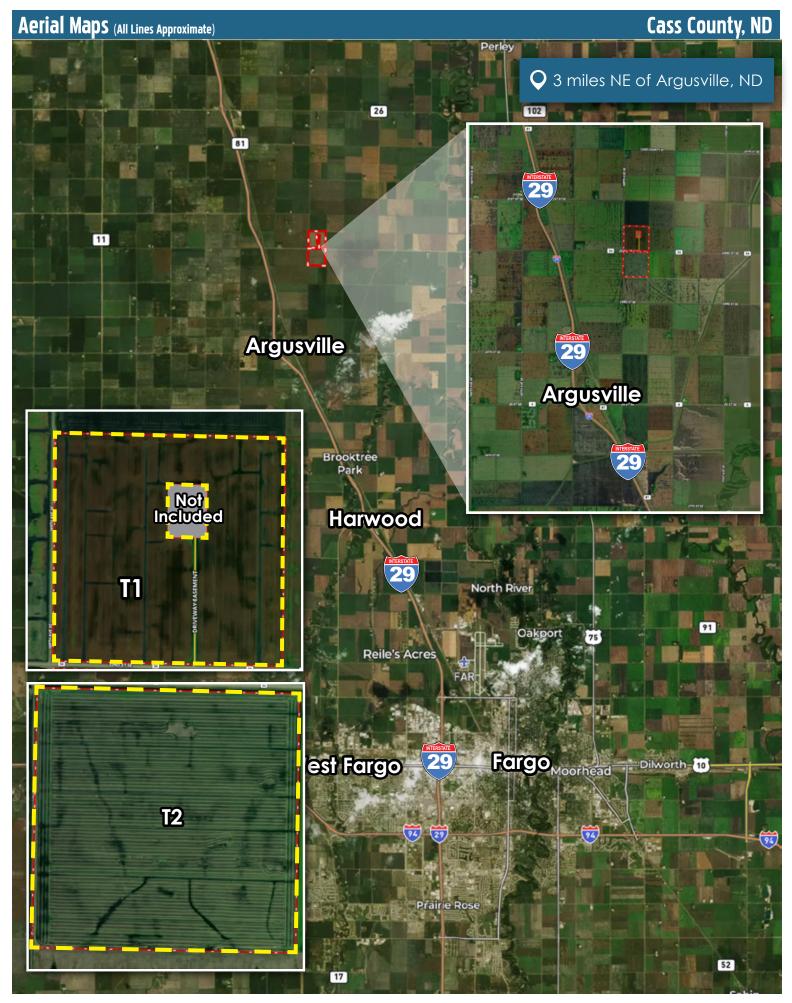


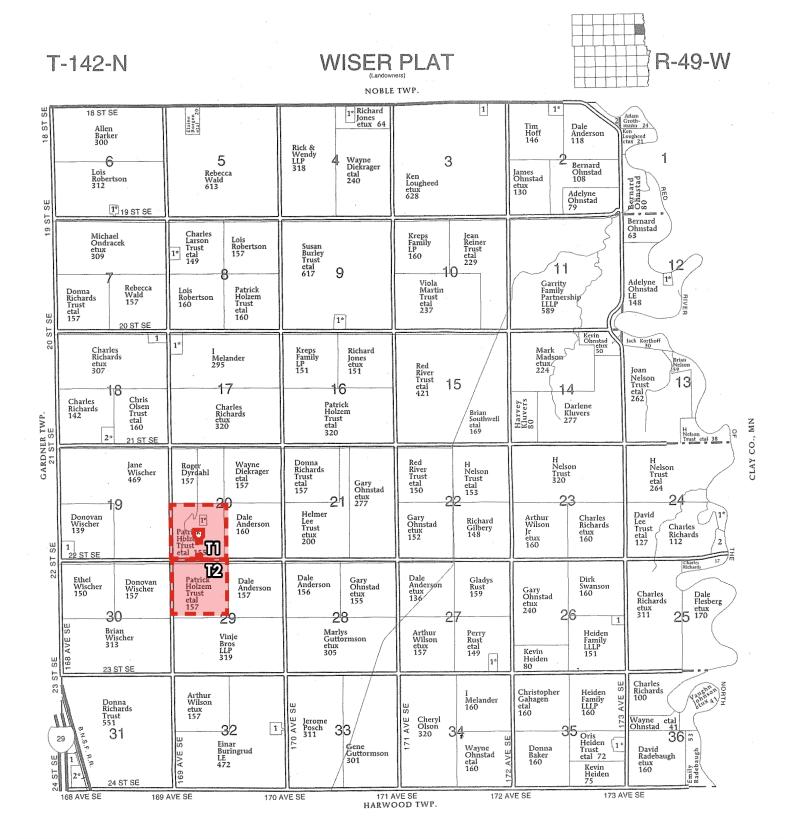
Lots with this symbol are linked together throughout the entire auction and will close together.

Notes:







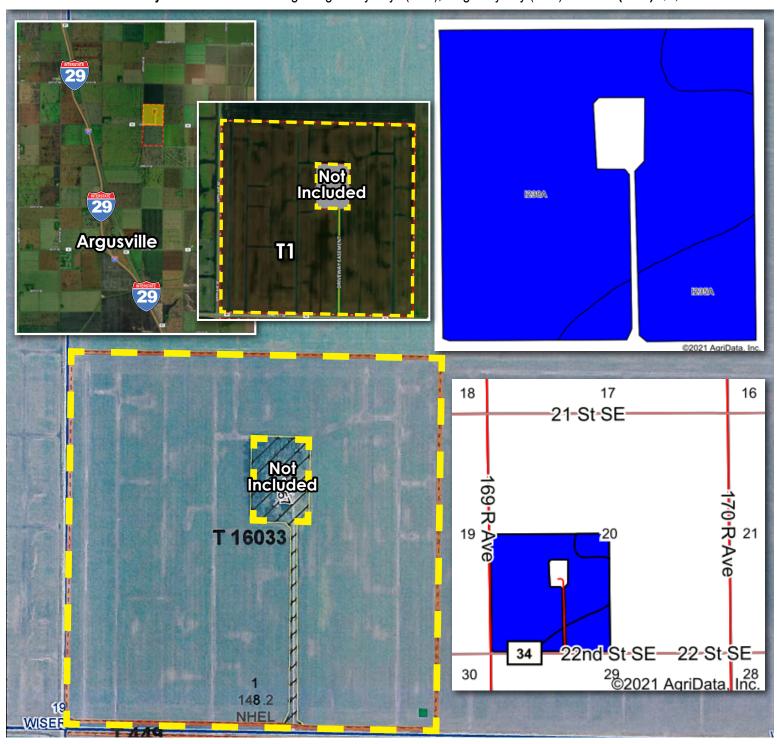


Wiser Township - Sections 20 & 29

Tract 1 - SW1/4 Section 20-142-49 • Tract 2 - NW1/4 Section 29-142-49

Total Acres: 312± • Cropland Acres: 302± • To Be Sold In 2 Tracts!

Description: SW1/4 (Less Acres) Section 20-142-49 • Total Acres: 155± • Cropland Acres: 148.27± • PID #: 70-0000-13579-000 Soil Productivity Index: 85 • Soils: Fargo-Hegne silty clays (79%), Fargo silty clay (21%) • Taxes (2020): \$2,289.64





Tract Boundary
Non-Cropland
Cropland
PLSS

Wetland Determination Identifiers

- Restricted Use
- ▼ Limited Restrictions
- Exempt from Conservation Compliance Provisions

1235A	Fargo silty clay, depressional, 0 to 1 percent slopes	31.05	20.9%		Weighted Average	84
	Fargo-Hegne silty clays, 0 to 1 percent slopes	117.22			llw	
Code	Soil Description	Acres	Percent of field	PI Legend	Non-Irr Class *c	Productivity Index

Parcel #:	70-0000-13579-000
Owner:	PATRICK J HOLZEM REVOCABLE TRUST ETAL
Address:	N/A WISER TWP ND 99999
Jurisdiction:	Wiser Township
Mortgage Company:	

Mail To:	PATRICK J HOLZEM REVOCABLE TRUST
	PO BOX 340
	MOORHEAD MN 56561-0340

SPECIAL ASSESSMENTS: If any special assessment districts are listed below they are for debt service type districts where improvements are financed and a yearly installment of principal and interest is attached to your tax billing. The "Principal Remaining" is the principal balance of the assessment that has not been billed on the tax statement. The "2021 Installment" is the proposed billing of principal and interest for the next tax year. The "Paid Specials" is a listing of the principal and interest payments made each year.

2020 Statement #200169133							
Mill Levy Rate:	184.01						
Consolidated:	\$1,899.92						
Specials:	\$0.00						
Drains:	\$389.72						
Other:	\$0.00						
Discounts:	\$95.00						
Pen/Int:	\$0.00						
1st Due:	\$0.00						
2nd Due:	\$0.00						
Amount Due:	\$0.00						
Grand Total Due:	\$0.00						

Statements

Year	Statement #	Туре	Tax	Penalty	Interest	Discount *	Paid	Balance	PAID
2020	200169133	Real Estate	\$2,289.64	\$0.00	\$0.00	\$95.00	\$2,194.64	\$0.00	Paid
2019	190167996	Real Estate	\$2,381.11	\$0.00	\$0.00	\$95.58	\$2,285.53	\$0.00	Paid
2018	180167239	Real Estate	\$2,753.38	\$0.00	\$0.00	\$91.11	\$2,662.27	\$0.00	Paid
2017	170166414	Real Estate	\$2,642.78	\$0.00	\$0.00	\$85.48	\$2,557.30	\$0.00	Paid
2016	160166349	Real Estate	\$2,605.06	\$0.00	\$0.00	\$83.58	\$2,521.48	\$0.00	Paid
2015	150165748	Real Estate	\$2,600.87	\$0.00	\$0.00	\$83.37	\$2,517.50	\$0.00	Paid
2014	140164610	Real Estate	\$2,349.99	\$0.00	\$0.00	\$70.57	\$2,279.42	\$0.00	Paid

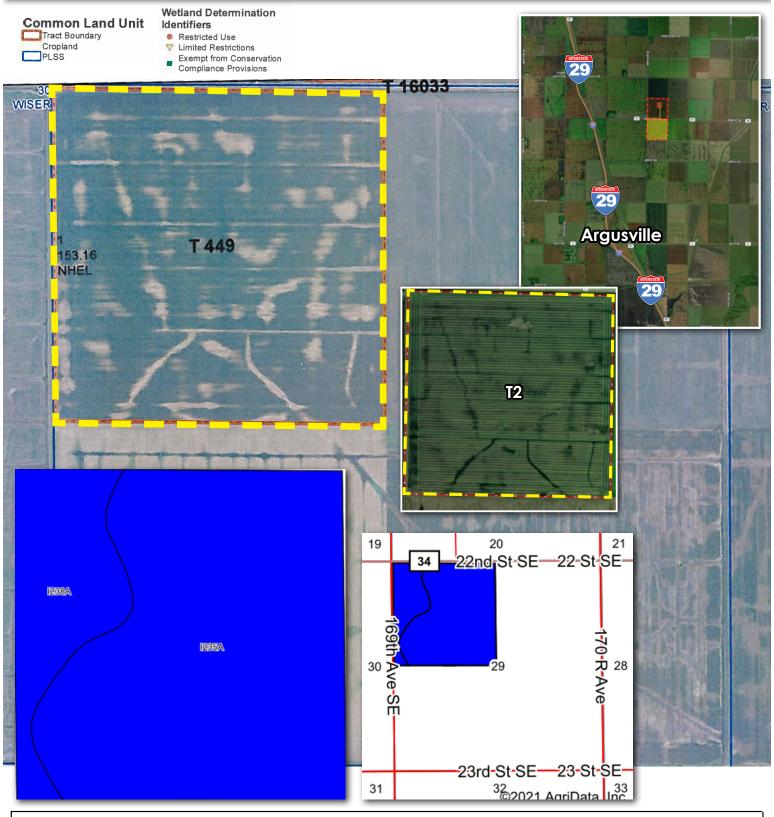
Assessments

	Agricultural	Res	idential	Comi	mercial		Taxable		Net Taxable
Year	Land	Land	Building	Land	Building	Total	Value Before Credits	Credits	Value
2020	\$206,500.00	\$0.00	\$0.00	\$0.00	\$0.00	\$206,500.00	\$10,325.00	\$0.00	\$10,325.00
2019	\$203,700.00	\$0.00	\$0.00	\$0.00	\$0.00	\$203,700.00	\$10,185.00	\$0.00	\$10,185.00
2018	\$195,900.00	\$0.00	\$0.00	\$0.00	\$0.00	\$195,900.00	\$9,795.00	\$0.00	\$9,795.00
2017	\$190,000.00	\$0.00	\$0.00	\$0.00	\$0.00	\$190,000.00	\$9,500.00	\$0.00	\$9,500.00
2016	\$190,000.00	\$0.00	\$0.00	\$0.00	\$0.00	\$190,000.00	\$9,500.00	\$0.00	\$9,500.00
2015	\$184,400.00	\$0.00	\$0.00	\$0.00	\$0.00	\$184,400.00	\$9,220.00	\$0.00	\$9,220.00
2014	\$170,800.00	\$0.00	\$0.00	\$0.00	\$0.00	\$170,800.00	\$8,540.00	\$0.00	\$8,540.00





Description: NW1/4 (Less Drain) Section 29-142-49 • Total Acres: 157± • Cropland Acres: 153.16± • PID #: 70-0000-13618-000 Soil Productivity Index: 86 • Soils: Fargo silty clay (79%), Fargo-Hegne silty clays (21%) • Taxes (2020): \$2,377.66



Code	Soil Description	Acres	Percent of field	PI Legend	Non-Irr Class *c	Productivity Index			
1235A	Fargo silty clay, depressional, 0 to 1 percent slopes	120.45	78.6%		IIIw	86			
1238A	Fargo-Hegne silty clays, 0 to 1 percent slopes	32.71	21.4%		llw	84			
	Weighted Average								

Parcel #:	70-0000-13618-000
Owner:	PATRICK J HOLZEM REVOCABLE TRUST ETAL
Address:	N/A WISER TWP ND 99999
Jurisdiction:	Wiser Township
Mortgage Company:	WELLS FARGO BANK REAL ESTATE

Mail To:	PATRICK J HOLZEM REVOCABLE TRUST
	PO BOX 340
	MOORHEAD MN 56561-0340

SPECIAL ASSESSMENTS: If any special assessment districts are listed below they are for debt service type districts where improvements are financed and a yearly installment of principal and interest is attached to your tax billing. The "Principal Remaining" is the principal balance of the assessment that has not been billed on the tax statement. The "2021 Installment" is the proposed billing of principal and interest for the next tax year. The "Paid Specials" is a listing of the principal and interest payments made each year.

2020 Statement #200169133								
Mill Levy Rate:	184.01							
Consolidated:	\$1,979.94							
Specials:	\$0.00							
Drains:	\$397.72							
Other:	\$0.00							
Discounts:	\$99.00							
Pen/Int:	\$0.00							
1st Due:	\$0.00							
2nd Due:	\$0.00							
Amount Due:	\$0.00							
Grand Total Due:	\$0.00							

Statements

Year	Statement #	Туре	Tax	Penalty	Interest	Discount *	Paid	Balance	PAID
2020	200169187	Real Estate	\$2,377.66	\$0.00	\$0.00	\$99.00	\$2,278.66	\$0.00	Paid
2019	190168051	Real Estate	\$2,437.17	\$0.00	\$0.00	\$97.78	\$2,339.39	\$0.00	Paid
2018	180167294	Real Estate	\$2,813.36	\$0.00	\$0.00	\$93.20	\$2,720.16	\$0.00	Paid
2017	170166469	Real Estate	\$2,701.92	\$0.00	\$0.00	\$87.41	\$2,614.51	\$0.00	Paid
2016	160166402	Real Estate	\$2,663.51	\$0.00	\$0.00	\$85.48	\$2,578.03	\$0.00	Paid
2015	150165801	Real Estate	\$2,659.61	\$0.00	\$0.00	\$85.27	\$2,574.34	\$0.00	Paid
2014	140164663	Real Estate	\$2,408.35	\$0.00	\$0.00	\$72.18	\$2,336.17	\$0.00	Paid

Assessments

	Agricultural	Res	idential	Comi	mercial		Taxable		Net Taxable
Year	Land	Land	Building	Land	Building	Total	Value Before Credits	Credits	Value
2020	\$215,200.00	\$0.00	\$0.00	\$0.00	\$0.00	\$215,200.00	\$10,760.00	\$0.00	\$10,760.00
2019	\$208,400.00	\$0.00	\$0.00	\$0.00	\$0.00	\$208,400.00	\$10,420.00	\$0.00	\$10,420.00
2018	\$200,400.00	\$0.00	\$0.00	\$0.00	\$0.00	\$200,400.00	\$10,020.00	\$0.00	\$10,020.00
2017	\$194,300.00	\$0.00	\$0.00	\$0.00	\$0.00	\$194,300.00	\$9,715.00	\$0.00	\$9,715.00
2016	\$194,300.00	\$0.00	\$0.00	\$0.00	\$0.00	\$194,300.00	\$9,715.00	\$0.00	\$9,715.00
2015	\$188,600.00	\$0.00	\$0.00	\$0.00	\$0.00	\$188,600.00	\$9,430.00	\$0.00	\$9,430.00
2014	\$174,700.00	\$0.00	\$0.00	\$0.00	\$0.00	\$174,700.00	\$8,735.00	\$0.00	\$8,735.00





Tract 1 & 2 Abbreviated 156 Farm Records

Cass County, ND

FARM: 10360

North Dakota

U.S. Department of Agriculture

Farm Service Agency

Prepared: 2/22/21 11:50 AM Crop Year: 2021

Cass

Report ID: FSA-156EZ

Abbreviated 156 Farm Record

Page: 4 of 4

DISCLAIMER: This is data extracted from the web farm database. Because of potential messaging failures in MIDAS, this data is not guaranteed to be an accurate and complete representation of data contained in the MIDAS system, which is the system of record for Farm Records.

Crop

Base Acreage PLC Yield **CRP Reduction**

CCC-505

Total Base Acres:

154.64

Owners: HOLZEM, PATRICK - PATRICK J J

DEBORAH A HOLZEM REVOCABLE TRUST

Other Producers: None

Tract Number: 16033

Description SW 20-142-49

FSA Physical Location: Cass, ND ANSI Physical Location: Cass, ND

BIA Range Unit Number:

HEL Status: NHEL: no agricultural commodity planted on undetermined fields

Tract does not contain a wetland

Recon Number

2019 - 1

WL Violations: None

Wetland Status:

						CRP	
Farmland	Cropland	DCP Cropland	WBP	WRP	EWP	Cropland	GRP
155.77	148.2	148.2	0.0	0.0	0.0	0.0	0.0
State Conservation	Other Conservation	Effective DCP Cropland	Double Cropped		MPL/FWP	Native Sod	
0.0	0.0	148.2	0.0		0.0	0.0	

Crop	Base Acreage	PLC Yield	CCC-505 CRP Reduction
WHEAT	58.68	63	0.00
CORN	29.86	94	0.00
SOYBEANS	58.68	31	0.00

Total Base Acres:

147.22

Owners: HOLZEM, PATRICK - PATRICK J J

DEBORAH A HOLZEM REVOCABLE TRUST

Other Producers: None

Tract Number: 449

Description NW 29-142-49

FSA Physical Location: Cass, ND ANSI Physical Location: Cass, ND

BIA Range Unit Number:

HEL Status: NHEL: no agricultural commodity planted on undetermined fields

Tract does not contain a wetland Wetland Status:

WL Violations: None

Farmland	Cropland	DCP Cropland	WBP	WRP	EWP	CRP Cropland	GRP
153.16	153.16	153.16	0.0	0.0	0.0	0.0	0.0
State Conservation	Other Conservation	Effective DCP Cropland	Double Cropped		MPL/FWP	Native Sod	
0.0	0.0	153.16	0.0		0.0	0.0	

Crop	Base Acreage	PLC Yield	CCC-505 CRP Reduction
WHEAT	60.66	63	0.00
CORN	30.86	94	0.00
SOYBEANS	60.66	31	0.00



MN, ND, SD Rev0418

SteffesGroup.com

				Date:
Received of				
Whose address is				
SS#	Phone #	the sum of	in the form of	as earnest money
and in part payment o	of the purchase of real estate sold l	by Auction and described as follows:		
	= -			
Earnest money herein	nafter receipted for			······ \$
Balance to be paid as	s follows·····			······ \$
BUYER acknowledge agrees to close as pro approximating SELLE	es purchase of the real estate subje rovided herein and therein. BUYER ER'S damages upon BUYERS bread in the above referenced documents	ct to Terms and Conditions of this contra acknowledges and agrees that the amou ch; that SELLER'S actual damages upon	alt, or otherwise as agreed in writing by Bi act, subject to the Terms and Conditions o nt of deposit is reasonable; that the partie BUYER'S breach may be difficult or impo- liquidated damages; and that such forfeit	f the Buyer's Prospectus, and is have endeavored to fix a deposit ssible to ascertain; that failure
commitment for an ov	wner's policy of title insurance in the	he amount of the purchase price. Seller	n abstract of title updated to a current dat shall provide good and marketable title. Zo and public roads shall not be deemed enco	oning ordinances, building and use
SELLER, then said ea sale is approved by the promptly as above se Payment shall not co	arnest money shall be refunded and the SELLER and the SELLER'S title et forth, then the SELLER shall be p enstitute an election of remedies or	d all rights of the BUYER terminated, exc is marketable and the buyer for any reas paid the earnest money so held in escrow	days after notice containing a written state that BUYER may waive defects and ele on fails, neglects, or refuses to complete as liquidated damages for such failure to and all other remedies against BUYER, in	ect to purchase. However, if said purchase, and to make payment consummate the purchase.
	R nor SELLER'S AGENT make any ainst the property subsequent to the		oncerning the amount of real estate taxes	or special assessments, which
BUYER agrees to pay	y of the rea	I state taxes and installments and specia	nstallment of special assessments due and I assessments due and payable in ER agrees to pay the Minnesota State Dec	SELLER warrants
6. North Dakota Taxes	s:			
	es:			
8. The property is to I reservations and rest		deed, free and clear of all encumbra	ances except special assessments, existir	ng tenancies, easements,
9. Closing of the sale	is to be on or before			Possession will be at closing
limited to water quality		ation and condition, radon gas, asbestos	ion of the property prior to purchase for c , presence of lead based paint, and any a	
representations, agre	eements, or understanding not set f		entire agreement and neither party has re arty hereto. This contract shall control wit ction.	
			ancies, public roads and matters that a su , TOTAL ACREAGE, TILLABLE ACREAGE	
			eller intends to perform an IRC Section 10 and all claims, costs, liabilites, or delays	
	ees to an assignment of this contra			
14. Steffes Group, Inc	c. stipulates they represent the SEL	LER in this transaction.		
Buyer:			Seller:	
			Seller's Printed Name & Address:	
Steffes Group, Inc.				

11

Cass County, ND

Closing Tuesday, March 23 at 12PM §



2000 Main Avenue East West Fargo, ND 58078 701.237.9173 P | 701.237.0976 F

701.203.8400 P | Grand Forks, ND 58201

701.580.2426 | Watford City, ND 58854

24400 MN Hwy 22 South Litchfield, MN 55355 320.693.9371 P | 320.693.9373 F

1688 Hwy 9 | Larchwood, IA 51241 712.477.2144 P | 712.477.2577 F

308.217.4508 | Lexington, NE 68850

SteffesGroup.com

2245 East Bluegrass Road Mt. Pleasant, IA 52641 319.385.2000 P | 319.385.4709 F

641.423.1947 | Mason City, IA 50401

515.432.6000 P | Ames, IA 50010